### WINDY GAP FIRMING PROJECT CSU WATER LEADERS

May 10, 2018





#### Presentation Overview

Background


Ownership

Planning & Permitting

Design

Mitigation & Enhancement

Funding





# Colorado – Big Thompson System

Water Collection and **Distribution Systems** poudre Rive Northern Water Northern Water Horsetooth Reservoir Boundaries Rocky Mountain Greele National Lake Estes Park Continental Loveland Divide Flatiron Reservoir 1.... Mary's Lake South Carter Lake Pinewood Grand Reservoir Shadow Mountain Berthoud Ft. Morgan Reservoir rand Lake Willow Creek Reservoir = (TP) Boulder Reservoir Lake Granby Kremmling River Windy Gap COLORADO colorado Project Boulde Broomfield Green Mountain Reservoir Section shown above Canal C-BT Reservoir Pipeline Municipalities Section not shown --- Tunnel NW Boundaries Dam SWSP Pipeline PVP Pipeline Nower Plant O Pump Plant NW Headquarters

Background

Ownership

Planning & Permitting

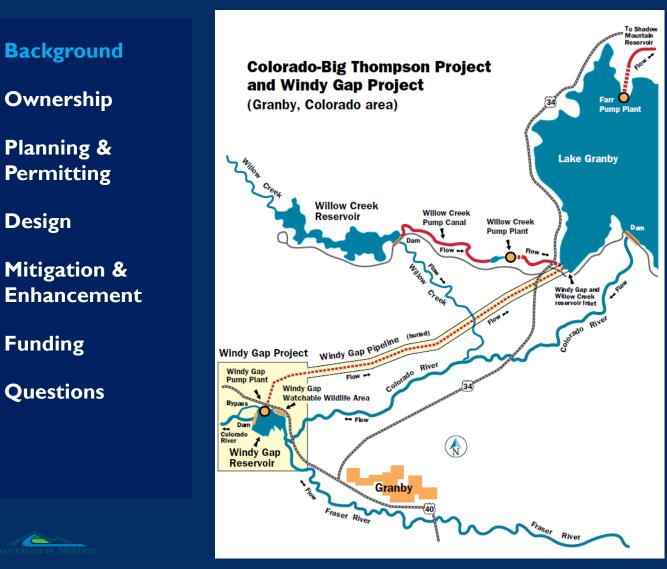
Design

Mitigation & Enhancement

Funding



# Northern Water and the Municipal Subdistrict



Design

Funding

Six Cities: Water Rights Gap Project 1985

# Windy Gap Operations

#### Background

Ownership

Planning & Permitting

Design

Mitigation & Enhancement

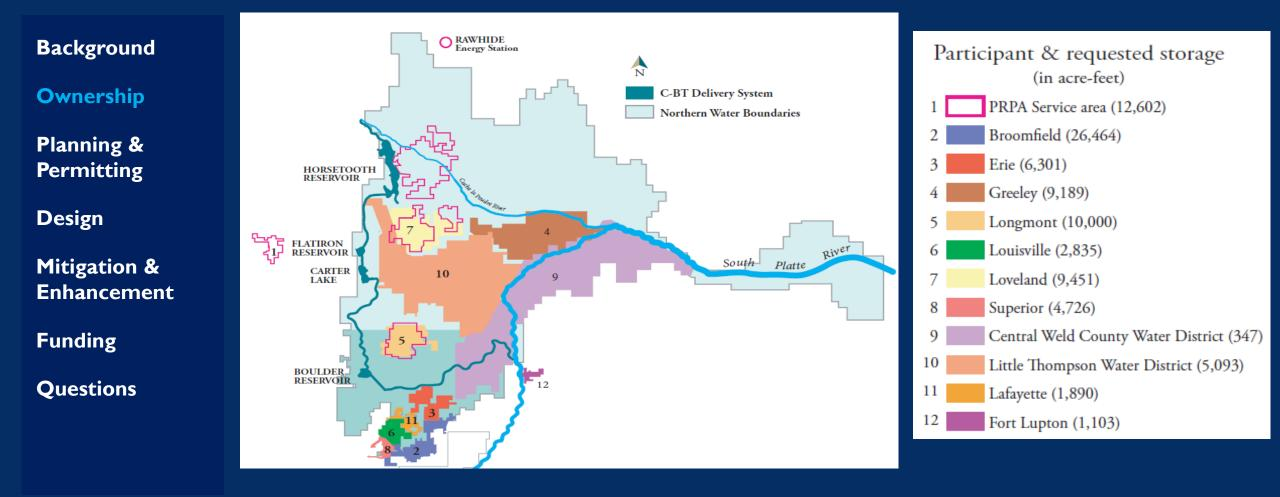
Funding



- Average Yield 18,000
  AF/year to 14 Public
  Entities
- 'Firm Yield': Zero
  - Junior Water Right
  - Lack of Storage
- Dedicated Storage
  Required



## Participant Project





# NEPA Preferred Alternative

Background

Ownership

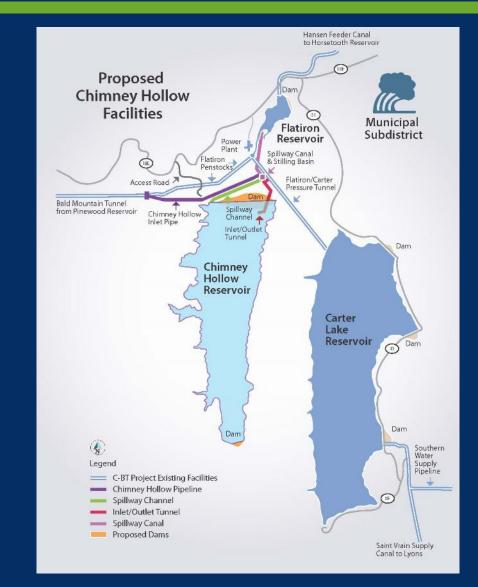
Planning & Permitting

Design

Mitigation & Enhancement

Funding

Questions



<u>Chimney Hollow Reservoir</u> East-Slope Storage □ Off-Channel Reservoir □ 90,000 AF capacity 30,000 AF/year firm yield □ Utilizes existing C-BT facilities □ Creates Public Open Space



# Permitting Completed!

Background

Ownership

Planning & Permitting

Design

Mitigation & Enhancement

Funding

Questions

Scoping (2003)

Draft EIS (August 2008)

Biological Opinion for ESA Compliance (Feb 2010)

- Colorado Fish and Wildlife Mitigation Plan (June 2011)
- Colorado Fish and Wildlife Enhancement Plan (June 2011)
- Final EIS (November 2011)
- Fish and Wildlife Coordination Report (March 2012)
  - 1041 Permit from Grand County (Dec 2012), includes:
    - IGA with Grand County
    - Windy Gap Reservoir Bypass Funding Agreement
    - Learning By Doing Agreement
    - Grand Lake Clarity MOU with Grand County (June 2012) Conveyance Contract 2014
    - Record of Decision 2014
- Corps of Engineers:
  - CDPHE 401 certification 2016
  - ✓ 404 Permit June 2017



# Final Design

Background

Ownership

Planning & Permitting

Design

Mitigation & Enhancement

Funding





## Schedule

S

#### Background

Ownership

Planning & Permitting

Design

Mitigation & Enhancement

Funding

-	2016	2017	2018	2019	2020	2021	2022
Dam Design							
Project Financing							
Special Use Permit							
Procurement							
Construction							



## Protect the Colorado River

Background Ownership

Planning & Permitting

Design

Mitigation & Enhancement Funding Questions



Operational Commitments Flushing Flows Curtail diversions for stream temp Stream Restoration and Habitat Improvements Connectivity Channel □ Nutrient Reduction □ Water and Storage Total Investment in Colorado River: ~\$70M



## Colorado River Connectivity Channel

Background

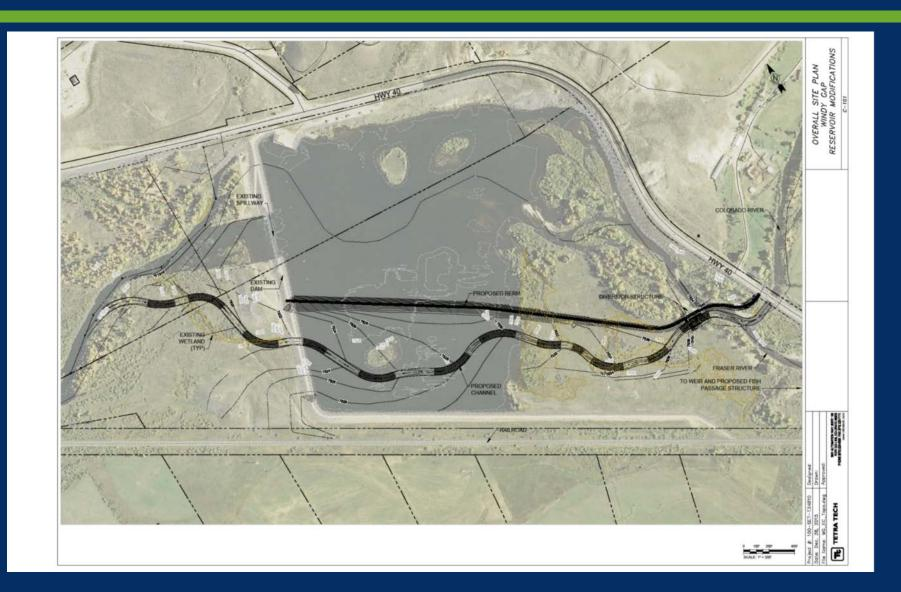
Ownership

Planning & Permitting

Design

Mitigation & Enhancement

Funding





# East Slope Mitigation

Background Ownership

Planning & Permitting

Design

Mitigation & Enhancement

Funding

Questions



3,400 acres Purchased in partnership between Larimer County and WGFP

#### Managed as Larimer County Open Space:

- Recreational lease to Larimer County
- Day-use only
- Non-motorized boating
- Joint development of property management plan
- Habitat Management

Wetland Mitigation

- Bank Credits
- Stream Restoration



# Costs and Financing

Background

Ownership

Planning & Permitting

Design

Mitigation & Enhancement

Funding

Questions

#### Program Cost: \$575M

- WGFP Water Activity Enterprise
- □ Subject to TABOR restrictions
- □ Financial Consultant: PFM
  - Payments based on utility rate structures and tap fees
- □ Two Financing Methods at Participant Level:
  - Pooled Financing:
    - Joint Municipal Bonds
    - CWCB Subordinate Loan (\$90M)
  - Cash Participants





#### Background Ownership Planning & Permitting

Design

Mitigation & Enhancement

Funding

